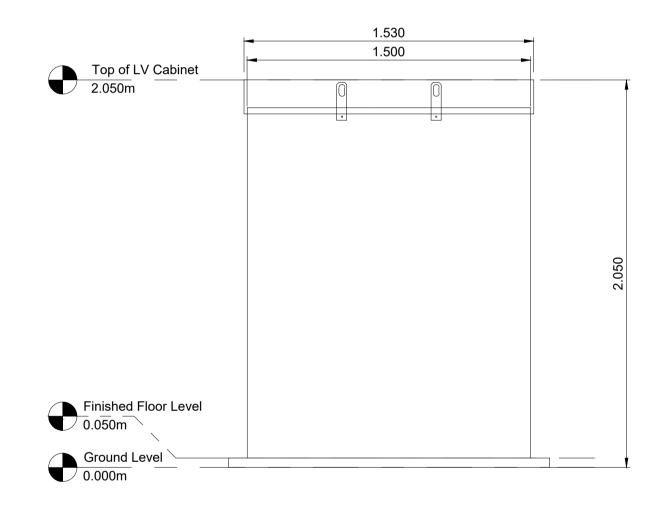
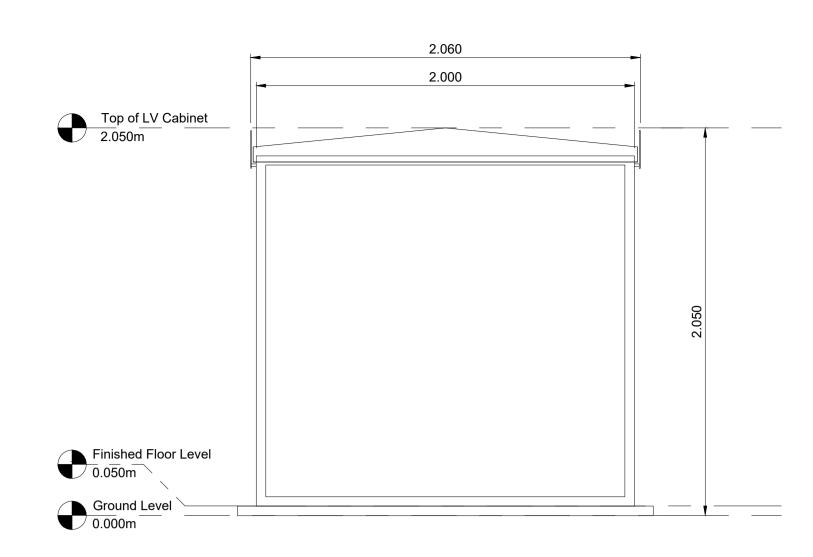


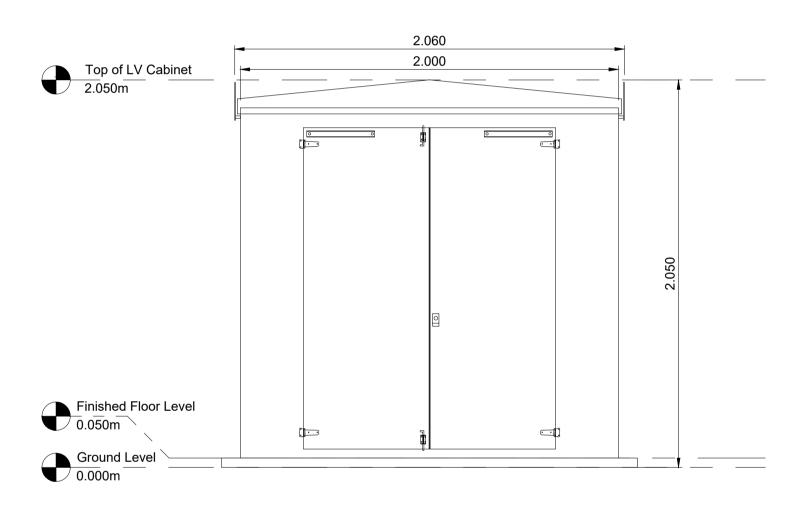
1 LV Cabinet Plan Scale 1:20 @ A1



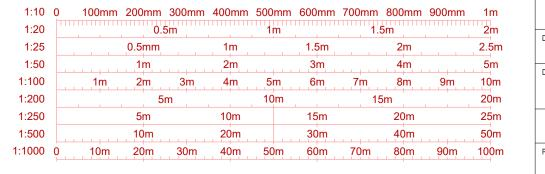
3 LV Cabinet East Elevation Scale 1:20 @ A1



2 LV Cabinet North Elevation Scale 1:20 @ A1



4 LV Cabinet South Elevation Scale 1:20 @ A1



Drawing Notes

- 1. All dimensions are shown in metres unless noted
- otherwise.

 2. Do not scale from this drawing.

1	19.06.2024	Notes amended	JH	AP
0	10.06.2024	LV Cabinet Plan and Elevations - Original	JH	EW
REV	DATE	DESCRIPTION	BY	CHK



Field Fora Montacute Yards 186 Shoreditch High Street London E1 6HU

PROJECT Knocknagael

LV Cabinet
Plan and Elevations

DISCIPLINE PLANNING

 FOR PLANNING

 SCALE DATE DRAWN BY CHECKED BY 1:20 @ A1 10.06.2024 JH EW JM

 PROJECT NO.
 DRAWING NO.
 REV.

 BTGBKNO01
 004.6
 01